

These documents have been scanned!

Do not place un-scanned documents beneath this notice!

Do not remove this notice from this file!

GPO Jacket No. 560-102 Print Order 61540 Rise Business Services, LLC Job=AZ15 5/13/2019

Box Number= AZ15039

Claim Begin-End: AMC423625-AMC423625

1 Initial Receipt



Å

United States Department of the Interior Bureau of Land Management BUSINESS & SUPPORT SVCS DIV ONE N CENTRAL AVE SUITE 800 PHOENIX, AZ 85004 -4427 Phone: (602) 417-9200

Receipt

No:

3336672

Transaction #: 3434224	
Date of Transaction: 07/06/2015	

CUSTOMER:

JAMES S KEAY JR 303 SUMMER ST BRIDGEWATER,MA 02324 US

LINE #	QTY	DESCRIPTION	REMARKS	UNIT PRICE	TOTAL
1	1.00	LOCATABLE MINERALS / MINING CLAIMS- NOT NEW-UNADJUD,ONE AUTH NO. ONLY / MINING CLAIM MONEY RECEIVED CASES: AMC423625/\$155.00		- n/a -	155.00
			TOTA	AL:	\$155.00

		PAYMENT INFORMATION		
NOTE: It	NOTE: Items will appear on credit card statement as "BLM O Mining Claim".			
1	AMOUNT:	155.00	POSTMARKED: N/A	
	TYPE:	CREDIT CARD	RECEIVED: 07/06/2015	
	NAME:	JAMES S KEAY JR 303 SUMMER ST BRIDGEWATER MA 02324 US		
	CARD NO:	XXXXXXXXXXX7183	AUTH CODE: 006067	
	NAME ON CARD:	JAMES S KEAY JR		
	EXPIRES:	10/2016		
	SIGNATURE:			

REMARKS

This receipt was generated by the automated BLM Collections and Billing System and is a paper representation of a portion of the official electronic record contained therein.



DEPARTMENT OF THE INTERIOR BUREAU OF LAND MANAGEMENT MINING CLAIMS

MC Maintenance Fees Paid Through the BLM Pay Portal

CBS Receipt: 3336672

Printed For Lead File # AMC423625

Agency Tracking ID: 1436204823	3		
Assessment Year: 2016 Number of BLM Serial Nr:			Serial Nr: 1
Paid On: 07/06/2015		Total Amount Paid: \$155.00	
Claim Name	BLM Serial No	Lead File No	Amount Paid
LAPAZ #8	AMC423625	AMC423625	\$155.00

NO WARRANTY IS MADE BY BLM FOR USE OF THE DATA FOR PURPOSES NOT INTENDED BY BLM

United States Department of the Interior
Bureau of Land Management
LANDS/RECREATION & PLANNING
ONE N CENTRAL AVE
PHOENIX, AZ 85004 -2203
Phone: 602-417-9200

Receipt

2816517

Transaction #: 2901719 Date of Transaction: 06/20/2013

ENTERED INTO COMPUTER

No:

CUSTOMER: JUL 10 2013 PB

JAMES S KEAY JR 303 SUMMER ST BRIDGEWATER, MA 02324-2622 US

LINE #	QTY	DESCRIPTION	REMARKS	UNIT PRICE	TOTAL
1	1.00	LOCATABLE MINERALS / MINING CLAIMS-NEW,UNADJUD, ONE OR MORE AUTH NOS / NEW MINING CLAIM LOCATION FEE \$34 CASES: AMC423625/\$34.00		- n/a -	34.00
2		LOCATABLE MINERALS / MINING CLAIMS-NEW,UNADJUD, ONE OR MORE AUTH NOS / NEW MINING CLAIM MAINT FEE \$140 CASES: AMC423625/\$140.00		- n/a -	140.00
3	1.00	LOCATABLE MINERALS / MINING CLAIMS-NEW,UNADJUD, ONE OR MORE AUTH NOS / NEW MINING CLAIM PROCESSING FEE \$15 CASES: AMC423625/\$15.00		- n/a -	15.00
			ΤΟΤΑ	L:	\$189.00

		PAYMENT INFORMATION	
1	AMOUNT:	189.00	POSTMARKED: 06/17/2013
	TYPE:	CHECK	RECEIVED: 06/19/2013
	CHECK NO:	0936	
		KEAY, JAMES S 303 SUMMER ST BRIDGEWATER MA 02324-2622 US	

REMARKS

This receipt was generated by the automated BLM Collections and Billing System and is a paper representation of a portion of the official electronic record contained therein.



NN 10 .813



These documents have been scanned!

Do not place un-scanned documents beneath this notice!

Do not remove this notice from this file!

GPO Jacket No. 560-102 Print Order 61540 Rise Business Services, LLC Job=AZ15 5/13/2019

Box Number= AZ15039

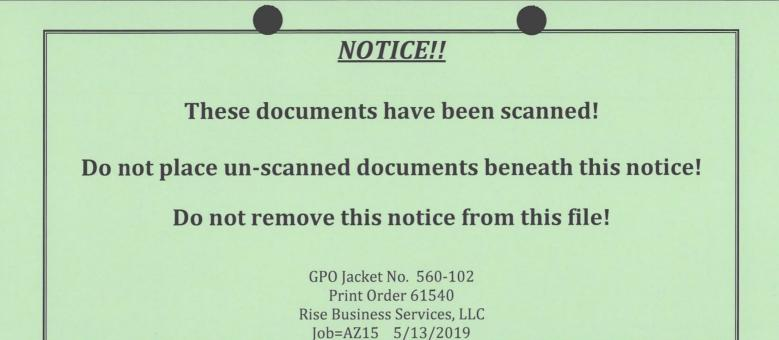
Claim Begin-End: AMC423625-AMC423625

2 Correspondence



NO DOCUMENTS FOUND

NO DOCUMENTS FOUND NO DOCUMENTS FOUND



Box Number= AZ15039

Claim Begin-End: AMC423625-AMC423625

3 Transfers



NO DOCUMENTS FOUND

NO DOCUMENTS FOUND NO DOCUMENTS FOUND

NOTICE!!

These documents have been scanned!

Do not place un-scanned documents beneath this notice!

Do not remove this notice from this file!

GPO Jacket No. 560-102 Print Order 61540 Rise Business Services, LLC Job=AZ15 5/13/2019

Box Number= AZ15039

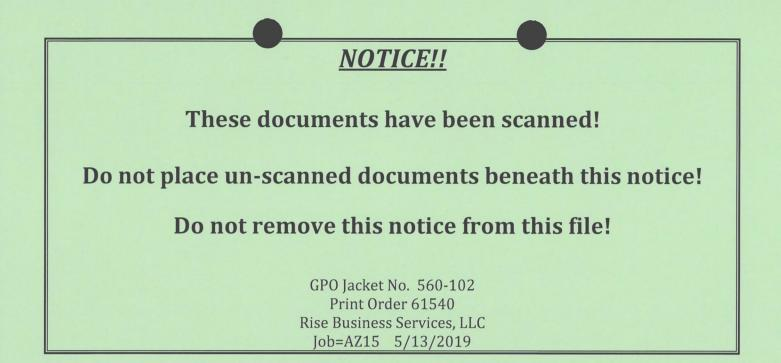
Claim Begin-End: AMC423625-AMC423625

4 Miscellaneous



NO DOCUMENTS FOUND

NO DOCUMENTS FOUND NO DOCUMENTS FOUND



Box Number= AZ15039

Claim Begin-End: AMC423625-AMC423625

5 Annual Filings



DEPARTMENT OF THE INTERIOR BUREAU OF LAND MANAGEMENT MINING CLAIMS MC Maintenance Fees Paid Through the BLM Pay Portal (by Date Paid)

Run Date/Time: 8/20/2018

Printed For Lead File # AMC423625

Agency Tracking ID: 1533777491 Assessment Year: 2019 Paid On: 8/9/2018

CBS Receipt: 4230778

Number of BLM Serial Nr: 1 Total Amount Paid: \$155.00

Claim Name	BLM Serial No	Lead File No	Amount Paid
LAPAZ #8	AMC423625	AMC423625	\$155.00

NO WARRANTY IS MADE BY BLM FOR USE OF THE DATA FOR PURPOSES NOT INTENDED BY BLM

Page 36 Of 316

United States Department of the Interior Bureau of Land Management BUSINESS & SUPPORT SVCS DIV		Receipt
ONE N CENTRAL AVE SUITE 800 PHOENIX, AZ 85004 -4427 Phone: 602-417-9200	No:	4230778
Transaction #: 4346060 Date of Transaction: 08/08/2018		
CUSTOMER:		
JAMES S. KEAY 1217 GLASTONBURY WAY		

Page 68 of 69

BEL AIR,MD 21014 US

Receipt

LINE #	QTY	DESCRIPTION	REMARKS	UNIT PRICE	TOTAL
1	1.00	LOCATABLE MINERALS / MINING CLAIMS- NOT NEW-UNADJUD,ONE AUTH NO. ONLY / MINING CLAIM MONEY RECEIVED CASES: AMC423625/\$155.00		- n/a -	155.00
			TOT	AL:	\$155.00

		PAYMENT INFORMATION		
NOTE: I	tems will appear on	credit card statement as "BLM O Minin	ıg Claim".	
1	AMOUNT:	155.00	POSTMARKED:	N/A
	TYPE:	CREDIT CARD	RECEIVED:	08/08/2018
		JAMES S. KEAY 1217 GLASTONBURY WAY BEL AIR MD 21014 US		
	CARD NO:	XXXXXXXXXXXX9663	AUTH CODE:	01139D
	NAME ON CARD:	JAMES S. KEAY		
	SIGNATURE:			

REMARKS

This receipt was generated by the automated BLM Collections and Billing System and is a paper representation of a portion of the official electronic record contained therein.

Run Date: 07/31/17



DEPARTMENT OF THE INTERIOR BUREAU OF LAND MANAGEMENT MINING CLAIMS

MC Maintenance Fees Paid Through the BLM Pay Portal

CBS Receipt: 3900322

Printed For Lead File # AMC423625

Agency Tracking ID: 1500826530

Assessment Year: 2018

Number of BLM Serial Nr: 1

Total Amount Paid: \$155.00

Paid On: 07/23/2017

Claim Name	BLM Serial No	Lead File No	Amount Paid
LAPAZ #8	AMC423625	AMC423625	\$155.00

.

United States Department of the Interior Bureau of Land Management BUSINESS & SUPPORT SVCS DIV ONE N CENTRAL AVE SUITE 800 PHOENIX, AZ 85004 -4427 Phone: 602-417-9200

Receipt

No:

3900322

Transaction #: 4009653 **Date of Transaction:** 07/23/2017

CUSTOMER:

JAMES S KEAY 1217 GLASTONBURY WAY BEL AIR,MD 21014 US

LINE #	QTY	DESCRIPTION	REMARKS	UNIT PRICE	TOTAL
1	1.00	LOCATABLE MINERALS / MINING CLAIMS- NOT NEW-UNADJUD,ONE AUTH NO. ONLY / MINING CLAIM MONEY RECEIVED CASES: AMC423625/\$155.00		- n/a -	155.00
			TOTA	AL:	\$155.00

		PAYMENT INFORMATION		
NOTE: It	ems will appear on o	credit card statement as "BLM O Mining	Claim".	
1	AMOUNT:	155.00 POSTMARKED: N/A		
	TYPE:	CREDIT CARD RECEIVED: 07/23/2017		
	NAME:	JAMES S KEAY 1217 GLASTONBURY WAY BEL AIR MD 21014 US		
	CARD NO:	XXXXXXXXXXXX9268	AUTH CODE: 171874	
	NAME ON CARD:	JAMES S KEAY		
	EXPIRES:	09/2020		
	SIGNATURE:			

REMARKS

This receipt was generated by the automated BLM Collections and Billing System and is a paper representation of a portion of the official electronic record contained therein.

Run Date: 08/01/16



DEPARTMENT OF THE INTERIOR BUREAU OF LAND MANAGEMENT MINING CLAIMS

MC Maintenance Fees Paid Through the BLM Pay Portal

CBS Receipt: 3610848

Printed For Lead File # AMC423625

Agency Tracking ID: 1469026211Assessment Year: 2017Number of BLM Serial Nr: 1Paid On: 07/20/2016Total Amount Paid: \$155.00Claim NameBLM Serial NoLead File NoAmount PaidLAPAZ #8AMC423625\$155.00

NO WARRANTY IS MADE BY BLM FOR USE OF THE DATA FOR PURPOSES NOT INTENDED BY BLM

United States Department of the Interior Bureau of Land Management BUSINESS & SUPPORT SVCS DIV

ONE N CENTRAL AVE SUITE 800 PHOENIX, AZ 85004 -4427 Phone: (602) 417-9200 Receipt

No:

3610848

Transaction #: 3714378
Date of Transaction: 07/20/2016

CUSTOMER:

JAMES S KEAY 1217 GLASTONBURY WAY BEL AIR,MD 21014 US

LINE #	QTY	DESCRIPTION	REMARKS	UNIT PRICE	TOTAL
1	1.00	LOCATABLE MINERALS / MINING CLAIMS- NOT NEW-UNADJUD,ONE AUTH NO. ONLY / MINING CLAIM MONEY RECEIVED CASES: AMC423625/\$155.00		- n/a -	155.00
	-		ΤΟΤΑ	AL:	\$155.00

		PAYMENT INFORMATION		
NOTE: It	ems will appear on c	credit card statement as "BLM O Mining	Claim".	
1	AMOUNT:	155.00	POSTMARKED:	N/A
	TYPE:	CREDIT CARD	RECEIVED:	07/20/2016
		JAMES S KEAY 1217 GLASTONBURY WAY BEL AIR MD 21014 US		
	CARD NO:	XXXXXXXXXX5009	AUTH CODE:	101509
	NAME ON CARD:	JAMES S KEAY		
	EXPIRES:	07/2020	-	
	SIGNATURE:			

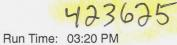
REMARKS

This receipt was generated by the automated BLM Collections and Billing System and is a paper representation of a portion of the official electronic record contained therein.

http://ilmnirm0ap301/cgibin/cbsp/zorder_search?screen_mode=RECEIPT

⁶ Ran Date: 08/13/14





DEPARTMENT OF THE INTERIOR BUREAU OF LAND MANAGEMENT MINING CLAIMS MC Maintenance Fees Paid Through the BLM Pay Portal

CBS Receipt: 3096946

Agency Tracking ID: 956621063

Assessment Year: 2015

Paid On: 08/08/2014

Number of BLM Serial Nr: 1

Total Amount Paid: \$155.00

Claim Name	BLM Serial No	Lead File No	Case Type	Amount Paid
LAPAZ #8	AMC423625	AMC423625	384101	\$155.00

NO WARRANTY IS MADE BY BLM FOR USE OF THE DATA FOR PURPOSES NOT INTENDED BY BLM

United States Department of the Interior Bureau of Land Management BUSINESS & SUPPORT SVCS DIV ONE N CENTRAL AVE SUITE 800 PHOENIX, AZ 85004 -4427 Phone: (602) 417-9200

No:

3096946

Receipt

Transaction #: 3188441 Date of Transaction: 08/08/2014 CUSTOMER: JAMES S KEAY JR 303 SUMMER ST BRIDGEWATER,MA 02324

LINE #	QTY	DESCRIPTION	REMARKS	UNIT PRICE	TOTAL
1	1.00	LOCATABLE MINERALS / MINING CLAIMS- NOT NEW-UNADJUD,ONE AUTH NO. ONLY / MINING CLAIM MONEY RECEIVED CASES: AMC423625/\$155.00		- n/a -	155.00
			ТОТ	4L:	\$155.00

		PAYMENT INFORMATION	
NOTE: It	ems will appear on o	credit card statement as "BLM Denver, C	'olorado".
1	AMOUNT:	155.00	POSTMARKED: N/A
	TYPE:	CREDIT CARD	RECEIVED: 08/08/2014
		JAMES S KEAY JR 303 SUMMER ST BRIDGEWATER MA 02324	· · ·
	CARD NO:	XXXXXXXXXX5009	AUTH CODE: 244487
	NAME ON CARD:	JAMES S KEAY JR	
	EXPIRES:	11/2016	
	SIGNATURE:		

REMARKS

This receipt was generated by the automated BLM Collections and Billing System and is a paper representation of a portion of the official electronic record contained therein.

Form 3830-5a (June 2012)

UNITED STATES DEPARTMENT OF THE INTERIOR BUREAU OF LAND MANAGEMENT MAINTENANCE FEE PAYMENT FORM FOR PLACER MINING CLAIMS

Remitter Name: JAMES S. KEAY	_
Mailing Address: 303 SUMMER STREET	_
City, State, Zip: BRIDGWATER MA 02324	
Check here if this is a change of address.	FOR COUNTY RECORDER'S USE

No. of claims	1	
Total due BLM \$	140.00	

AMC423625

- The maintenance fee may be paid by cash, check, money order, Bureau of Land Management (BLM) Declining Deposit Account, or credit card (VISA, American Express, Discover, or MasterCard). Payments must be remitted to the BLM State Office where your claim or site is recorded and received on or before September 1. If the payment is mailed, the envelope must be postmarked by a bona fide delivery service on or before September 1 and received at the proper BLM State Office within 15 calendar days after the due date. Payments may also be made by telephone using a credit card. A complete listing of BLM State Offices with their addresses and phone numbers can be found at <u>http://www.blm.gov</u>.
- 2. The maintenance fee for the following claim(s) applies to the assessment year 2014

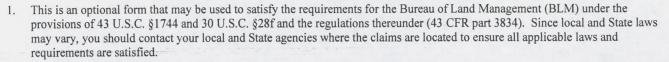
CLAIM NAME	BLM SERIAL NO.	ACRES IN CLAIM	PAYMENT DUE TO THE BLM (See Instructions on Page 2)
LA PAZ #8	AMC'	20	140.00
	423625		
		1.2	
			81.M 2013 PHD
	and hereas linear site		BL.MAZST 2013 AUG 20 PHDENIX.
			ST/ST/
SEP 0	6 2013		ARIZ
ВҮ:	10		DEFN IO: 2

Use a separate sheet for additional claim names, serial numbers, and claimant names and addresses.

386,9582

(Continued on page 2)

INSTRUCTIONS



- 2. This form should be used to pay the maintenance fee for placer mining claims only. To pay the maintenance fee for lode mining claims, mill sites or tunnel sites, use Form 3830-5.
- 3. Complete the section for the number of claims and the amount being remitted to the BLM.
- 4. Enter the year in paragraph 2 for the applicable assessment year.
- 5. List all mining claim names and the BLM serial number associated to the claim if the BLM has notified you what the serial number is. Every attempt should be made to include the current BLM serial number for each claim listed. List the acreage for each claim and the amount due based on the acreage. See the chart below for amounts due.
- 6. The maintenance fee for placer mining claims is paid for every 20 acres of the claim **or portion thereof**. When making a maintenance fee payment for your placer claim, you should make your payment in accordance with the following chart:

Number of acres in the claim	Maintenance Fee Payment Due Per Claim
< = 20 acres	\$140
> 20 acres but < = 40 acres	\$280
> 40 acres but < = 60 acres	\$420
> 60 acres but < = 80 acres	\$560
> 80 acres but < = 100 acres	\$700
> 100 acres but < = 120 acres	\$840
> 120 acres but < = 140 acres	\$980
> 140 acres but < = 160 acres	\$1,120
> 160 acres	Contact the BLM

Legend: > means greater than; < means less than; = means equal to

- 7. The name and current mailing addresses of the person paying the maintenance fee(s) should be listed at the top of the form. If this is a change of address for a claimant, that should also be noted.
- 8. If needed, an additional sheet can be used to continue listing claim names, BLM serial numbers, acres in claim, payment due or the name and current mailing address of additional claimants.
- 9. If paying by credit card, you must complete the following credit card information on page 4: (a) exact name on the face of the credit card; (b) amount paid; (c) type of card; (d) credit card number; (e) expiration date of the card; and (f) telephone number. You must also sign page 4 to show authorization to charge the credit card.

NOTICES

THE PRIVACY ACT and 43 CFR 2.48(d) require that you be furnished with the following information in connection with the information requested by this form.

AUTHORITY: 30 U.S.C. 28f and 43 CFR part 3834 permit collection of the information requested by this form. **PRINCIPAL PURPOSE:** The BLM will use the information you provide to record the annual maintenance fee payment for the claims listed and to verify that payment has been made in accordance with 30 U.S.C. 28f and 43 CFR part 3834.

ROUTINE USES: The BLM will only disclose this information in accordance with the provisions at 43 CFR 2.56(b) and (c). **EFFECT OF NOT PROVIDING INFORMATION:** Disclosure of the requested information is required by 30 U.S.C. 28f and 43 CFR part 3834 for claimants paying the annual maintenance fee. The use of this specific form when paying the maintenance fee is optional. However, when paying the maintenance fee, it is the requested information on this form that is required to be submitted along with the fee. Failure to submit all the required information will delay the BLM's processing of the information and may preclude the BLM's acceptance of the maintenance fee payment, which may result in forfeiture of the mining claim(s) by the claimant.

(Continued on page 3)

United States Departm of the Interior Bureau of Land Management LANDS/RECREATION & PLANNING ONE N CENTRAL AVE

PHOENIX, AZ 85004 -2203 Phone: 602-417-9200

Receipt

No:

2868582

Transaction #: 2954540 Date of Transaction: 08/29/2013

CUSTOMER:

JAMES S KEAY JR 303 SUMMER ST BRIDGEWATER,MA 02324-2622 US

LINE #	QTY	DESCRIPTION	REMARKS	UNIT PRICE	TOTAL
1	1.00	LOCATABLE MINERALS / MINING CLAIMS-NOT NEW- UNADJUD,ONE AUTH NO. ONLY / MINING CLAIM MONEY RECEIVED CASES: AMC423625/\$140.00	MAINT 2014/1	- n/a -	140.00
			TOTA	L:	\$140.00

PAYMENT INFORMATION					
NOTE: Items will appear on credit card statement as "Bureau of Land Mgmt CO".					
1	AMOUNT:	140.00	POSTMARKED: N/A		
	TYPE:	CREDIT CARD	RECEIVED: 08/29/2013		
		KEAY JR, JAMES S 303 SUMMER ST BRIDGEWATER MA 02324-2622 US			
	CARD NO:	XXXXXXXXXX5009	AUTH CODE: 126440		
	NAME ON CARD:	JAMES S KEAY			
	EXPIRES:	12/2016			
	SIGNATURE:				

	REMARKS	

This receipt was generated by the automated BLM Collections and Billing System and is a paper representation of a portion of the official electronic record contained therein.



These documents have been scanned!

Do not place un-scanned documents beneath this notice!

Do not remove this notice from this file!

GPO Jacket No. 560-102 Print Order 61540 Rise Business Services, LLC Job=AZ15 5/13/2019

Box Number= AZ15039

Claim Begin-End: AMC423625-AMC423625

6 Location Notices-Amendments and Supporting Documents



DEPARTMENT OF THE INTERIOR **BUREAU OF LAND MANAGEMENT MINING CLAIMS**

Run Date/Time: 07/10/2013 01:38 PM

(LIVE) Serial Register Page

Serial Number 01 05-10-1872;017STAT0091;30USC26,28,34 **Total Acres** Case Type 384101: LODE CLAIM AMC423625 20.660 Claim Name: LAPAZ #8 Lead File Number AMC423625 Commodity : **Case Disposition: ACTIVE Required Maintenance Fee:** \$140.00 Int Rel Name & Address KEAY JAMES S 303 SUMMER ST BRIDGEWATER, MA 02324-2622 CLAIMANT Quadrant District/Field_Office County Mer Twp Rng Sec LA PAZ 14 0050N 0130W 033 NE LAKE HAVASU FO Receipt Number Code Action Action Remarks Act Date 05/11/2013 LOCATION DATE 403 06/19/2013 395 RECORDATION NOTICE RECD 1 2816517 06/19/2013 484 LOCATION YEAR / MAINTENANCE 2013;\$140 2816517 06/19/2013 ACCT ADV IN LEAD FILE AMC423625; 501

Line Nr Remarks

NO WARRANTY IS MADE BY BLM FOR USE OF THE DATA FOR PURPOSES NOT INTENDED BY BLM Page 1 of 1

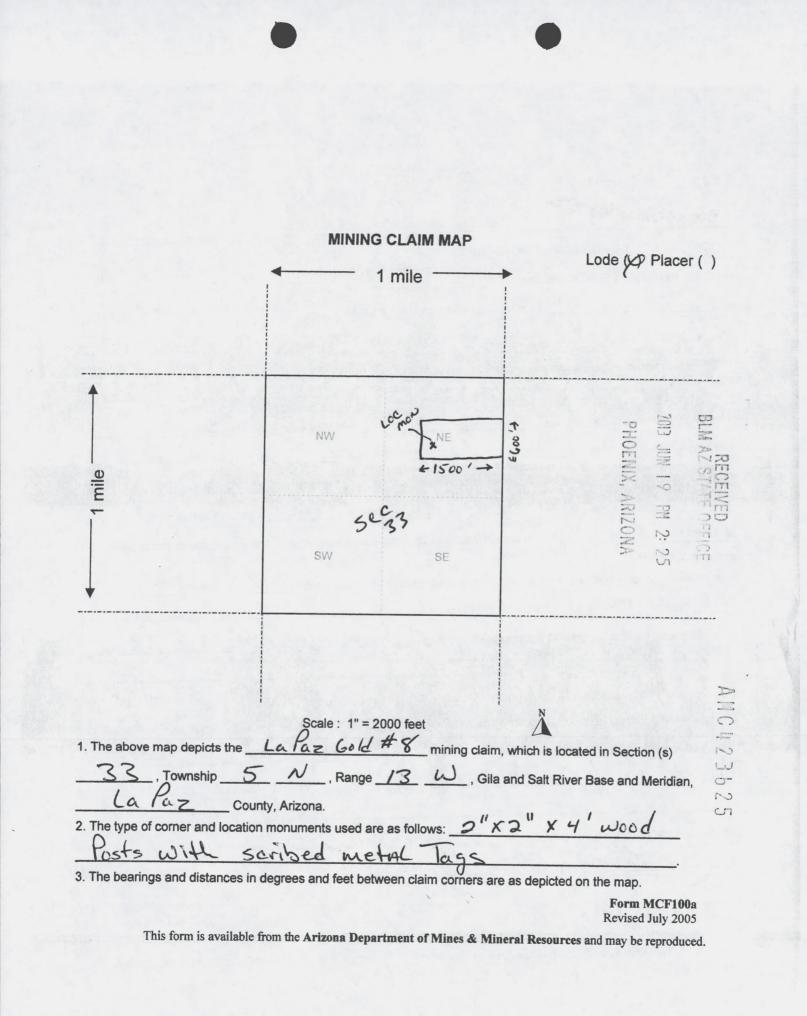
		STATUS ROORT
DATA ENTERED	IL 10 2013 B	MTP Checked by JUL 10 2013 PB GEO Checked by JUL 10 2013 PB
LEAD SERIAL NUMBER	АМС 42360	35 thru AMC
# OF CLAIMS & TYPE # LOE # PLA	DE	CHARGESLocation Fee @ $$34 = $$ Processing Fee @ $$15 = $$
	L SITE	Maintenance Fee @ \$140 = <u>\$ 140</u> Overage (+) <u>\$</u> Shortage (-) <u>\$</u> Other Fees <u>\$</u> TOTAL <u>\$ 189</u>
TOTAL CLAIM ACREA # OF LOCATORS?	GE?	
DOCUMENTS RECEIVE Over-the-Cour	ed VIA - nter () Mail (L)	Yes () No ()
BLM (1) F	T R OREST SERVICE ()	
SPLIT ESTATE - N/A		A () OTHER () ands? N/A () Yes () No ()
	ALS ON BLM LANDS REQUIRE C	PENING ORDERS FROM 1944 TO 1993 -
		ID () PVT MINERALS () WITHDRAWN LANDS ()
Claimant acknowled	lges that portions of the follow	ing claims(s) site(s) may be void or voidable.
		Signature of Claimant
******		JUDICATION ************************************
	DATE <u>8/16/13</u>	INITIALS AT

LOCATION NOTICE FOR LODE MINING CLAIM			200	- 0
NOTICE IS HEREBY GIVEN that the La Paz #8	BLM)EN		The second
lode mining claim has been located	Date Stamp	X, A	0	-
by James S. Keny Jr whose current mailing	Stamp	, ARIZON/	PH	4
address is 303 Summer ST) NA	2:2	Cit-
Bridgewater, MA 02324			Un	1
The general course of this claim is <u>East</u> a	nd it is situated in	100) 	
County, Arizona. This claim is 1500^{\prime} feet in length and <u>60</u>			uz.	
rom the location monument on which this location of		vidth. This cla	aim runs	\$
rom the location monument on which this location notice is posted approximately $\frac{1}{2}$	oximately 10	feet in a		
<u>Dest</u> direction to the <u>West</u> end line and <u>1490</u> feet in a	east direc	tion to the		
end line. This claim is marked by six monuments, one at e	ach corner and on	e at the cent	ter of ea	ch
the of the claim.				GI
The location monument on which this notice is posted is situated within S	Section 33	Township	5	
$\mathcal{N}_{\mathcal{N}}$, Range $\underline{13}_{\mathcal{N}}$, Gila Salt River Base and Meridian, Arizo	no and this alaim			
f the following quarter section (c) postion (c) Trunching (c)		encompasse	s portior	IS
f the following quarter section (s), section (s), Township (s) and Range (T5N, $R13W$	s) <u>NE 74</u>	, Sec	33	-
ila Salt River Base and Meridian, Arizona.				-
he locality of this claim with reference to some natural object or permane	ent monument and	additional in		1
any) concerning its locality are as follows: 1300 / Sour	th and	800'	Wer	1
to the NECONNER of Sec	1 33			
	a starting			-
ATED AND POSTED on the ground this day of	1 , 20 13.			-
DCATOR (s) James Skenn 0	, 20-3.			
1 th				
		Form I	MCF100	
		Revised J		

AMCU

23625

This form is available from the Arizona Department of Mines & Mineral Resources and may be reproduced.



Return of Remittance Form

Page 1 of 1

2

ŝ

25

PHOENIX, ARIZOWA

UNITED STATES DEPARTMENT OF THE INTERIOR BUREAU OF LAND MANAGEMENT

ONE N CENTRAL AVE, PHOENIX, AZ 85004-2203 Phone: (602)417-9200

NOTICE OF RETURN OF REMITTANCE

DATE : 06/04/2013 No : 42923

JAMES S KEAY 303 SUMMER ST BRIDGEWATER, MA 02324 US

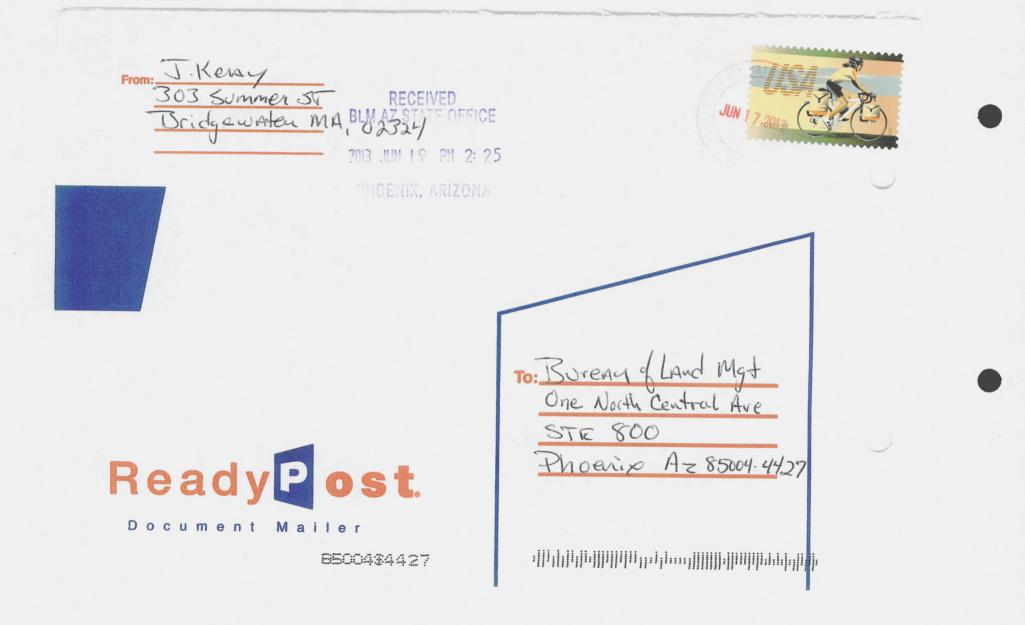
Check Number 0965

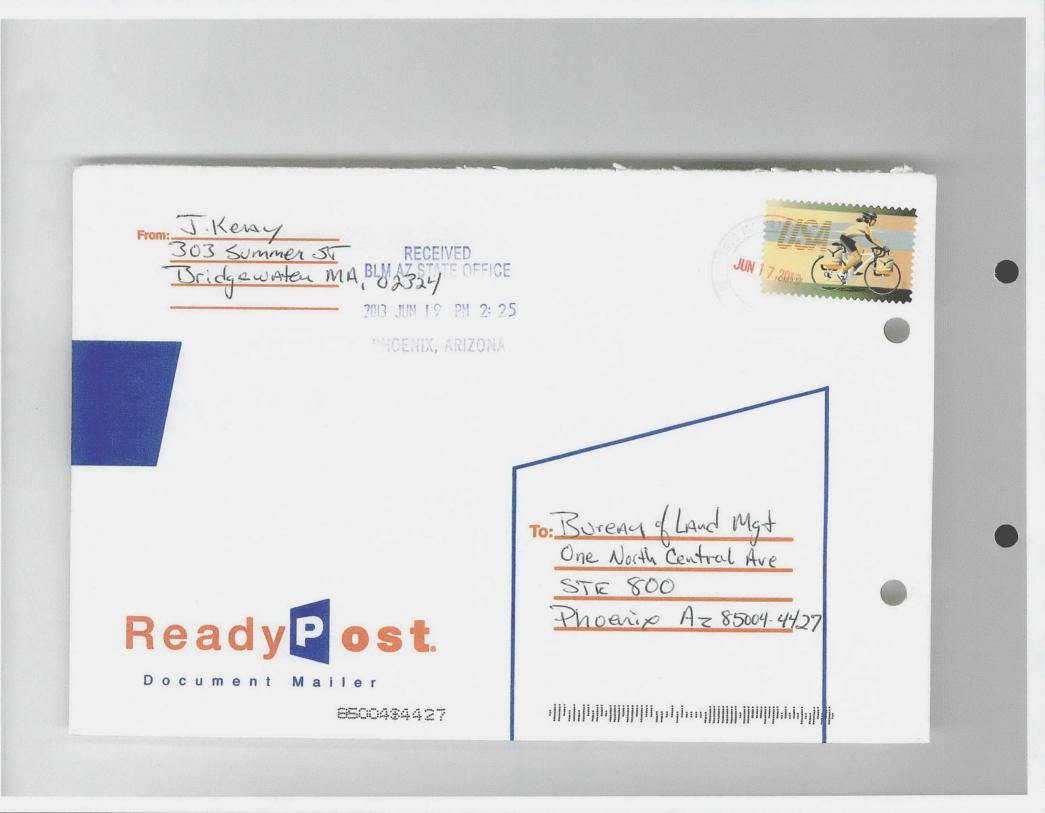
Amount 180.00 **Reference** No

Your Remittance(s) listed above is/are returned because of the following reason:

OTHER

Remarks: INSUFFICIENT MONIES (\$180) SENT FOR NEW LODE MINING LOCATION. FEE FOR NEW LODE MINING LOCATION IS \$189. RESUBMIT LOCATION NOTICE AND \$189 ON OR BEFORE THE 90TH DAY OF DATE OF LOCATION & POSTING ON THE GROUND.





DEPARTMENT OF INTERIOR BUREAU OF LAND MANAGEMENT

Input Parameters for Geographic Report with Land

System Id = CR

Admin State = AZ

Geo State = AZ

Casetype Begins With

Case Disp Txt = AUTHORIZED, CANCELLED, EXPIRED, PENDING, REJECTED, RELINQUISHED, WITHDRAWN

Mer Twp Rng =

Section =

Mtrs = 14 0050N 0130W 033, 14 0050N 0130W 999

Commodity =

Commodity Txt =

Pending Org =

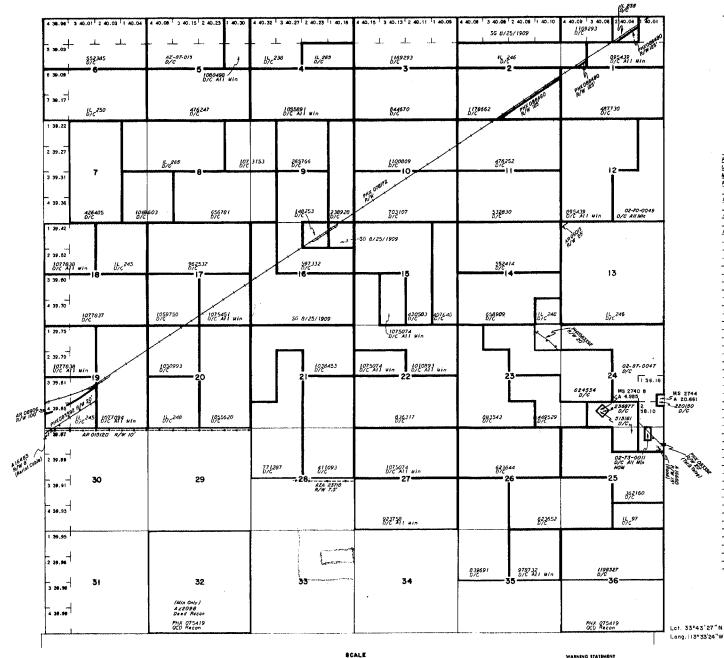
Pend Org Decode =

Total Rows Returned:

0

NO WARRANTY IS MADE BY BLM FOR USE OF THE DATA FOR PURPOSES NOT INTENDED BY BLM

STATUS OF PUBLIC DOMAIN



LA PAZ COUNTY

FOR ORDERS EFFECTING DISPOSAL OR USE OF UNIDENTIFIED LANDS WITHDRAWN FOR CLASSIFICATION, MINERALS, WATER AND/OR OTHER PUBLIC PURPOSES. REFER TO INDEX OF MISCELLANEOUS DOCUMENTS, DIST. NO. 5 GRAZING DIST. NO. 2 MD5 367



to 6 0 to 20 20 30 shains to the ineh WANNING STATEMENT This plat is the Discrete lectorie of Tule, and should be used only as a graphic dripplay of the township survey data Records herena da and reflect tille changes which may have been effected by lateral movements of rivers or other bolies of water Refer to the cedatiral survey information survey information